Renewable Energy Research and Demonstration Projects on Surface Mine Lands

Renewable Energy in West Virginia: Projects and Prospects in 2016

Brad D. Smith Foundation Hall, Marshall University
May 12, 2016

PRESENTED BY MARSHALL UNIVERSITY CENTER FOR ENVIRONMENTAL, GEOTECHNICAL AND APPLIED SCIENCES (SUPPORT FROM THE WEST VIRGINIA BROWNFIELDS ASSISTANCE CENTER AT MARSHALL UNIVERSITY)



Project Funding Details

Appalachian Regional Commission, West Virginia Division of Energy, and Matching Grant Cost Share Total ~\$1.3 million since 2010

Three Main Initiatives:

1. Surface Mine Land Property Evaluations for New Use

-Performed in conjunction with the WV Brownfields Assistance Center at Marshall University

2. Wind Energy Resource Studies on Surface Mine Land Properties

-conducted by Marshall University's Center for Environmental, Geotechnical, and Applied Sciences (CEGAS), with assistance from Marshall University's Center for Business and Economic Research

3. Renewable Energy (and Agriculture) Sub-grants on Surface Mine Land Properties

-Projects administered by CEGAS, in conjunction with the WV Brownfields Assistance Center at Marshall University



Blue Shades = Surface Mine Lands Surface Mine Lands (from WVDEP mining databases) in WV HANSFORD Approximately 400,000 acres GALLAGHER SMITHERS SHARON MOUNT BOOM Covers ~2.6% of total land DAWES area of the State Kanawha OHLEY ROBSON BECKWITH ESKDALE LEEWOOD LOCHGELLY SUMMERLEE NEWTOWN MIDWAY Boone HILL TOP KILSYTH 211 MOULE Raleigh DRY CREEK GREENW PINEY ARNETT COAL RIVER ROY PROSPERITY SKELTON HARPER SAXON Logan MARSHALL

Initiative 1

Surface Mine Land Property Evaluations for New Use

Some surface mine lands have infrastructure components that could be utilized for new use.

Based on specific site features, new business, industry, housing, agriculture and/or recreational opportunities may exist.

Sites are reviewed based on location, infrastructure, land owner interests, reclamation status, associated deep mine water pools (if present), and associated positive features

Property marketing packages are compiled for use by the land owner(s), WV Division of Energy, WV Brownfields Assistance Center, and/or local EDA's (7 packages compiled to date; others pending)





Initiative 2

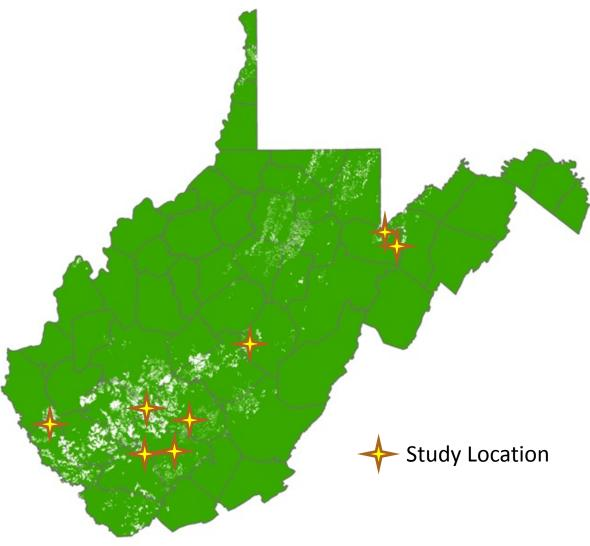
Wind Energy Resource Studies on Surface Mine Lands

Sonic Detection and Ranging (SODAR) Equipment used for data collection (data retrieved via satellite, solar panels and deep cycle batteries used for power supply)

Locations identified for evaluation based on elevation, available modeled wind data (AWS Truepower™), surface mine site conditions, and landowner interest/participation

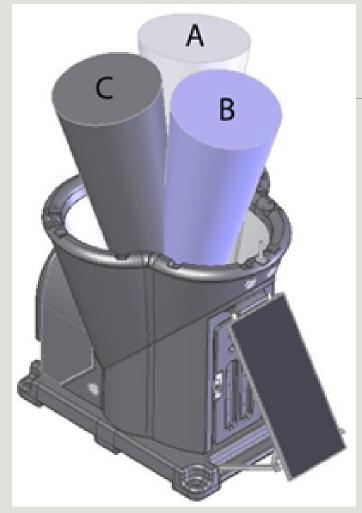
7 locations analyzed for wind energy production potential; 1 correlation study between SODAR and met. tower (last site just concluded – report being finalized); reports on WVDOE website

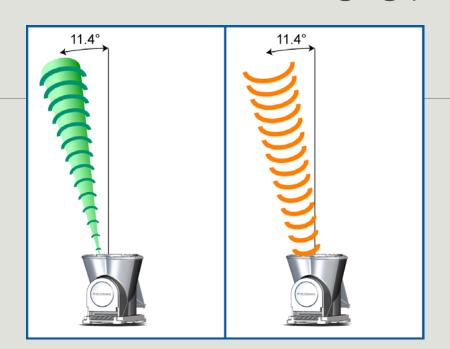


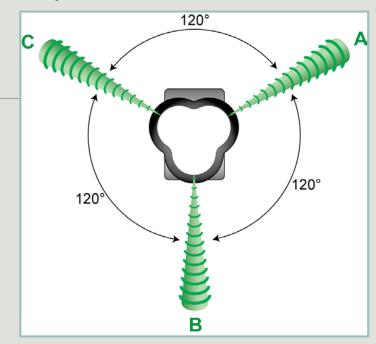




Sonic Detection and Ranging (SODAR)








SODAR Transmits high frequency acoustic pulses and measures how they scatter and return. Sources of scattering are irregularities in wind velocities, air temperature and density, causing acoustic refractive index changes. By measuring the Doppler shifted frequency of the returned signal, wind speed and direction at various altitudes are determined.



SODAR measures wind speed, wind direction and other atmospheric conditions from 40 to ~200 meters above the ground surface, at 4 to 5 second intervals.

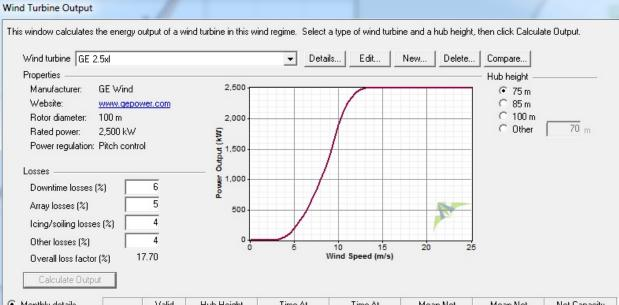
Collected data is loaded into Windographer™ software for analysis, using small, medium and largescale wind turbines for potential energy output determinations.

Measures Full Rotor Sweep





Example Wind Turbine Outputs



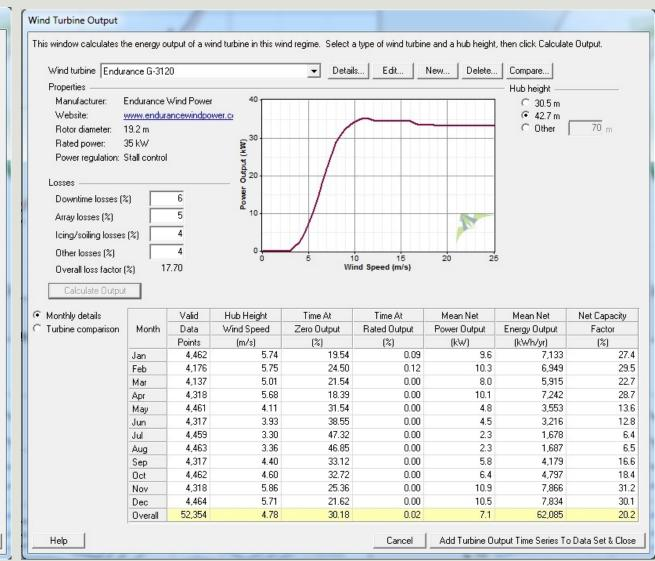
•	Monthly details
C	Turbine comparison

Help

	Valid	Hub Height	Time At	Time At	Mean Net	Mean Net	Net Capacity
Month	Data	Wind Speed	Zero Output	Rated Output	Power Output	Energy Output	Factor
	Points	(m/s)	(%)	(%)	(kW)	(kWh/yr)	(%)
Jan	4,462	7.03	9.48	4.86	607.5	451,975	24.3
Feb	4,176	6.76	13.36	5.48	636.8	427,941	25.5
Mar	4,137	5.94	12.98	0.12	429.3	319,413	17.2
Apr	4,318	6.53	10.24	1.69	556.3	400,536	22.3
May	4,461	4.76	21.95	0.00	210.5	156,606	8.4
Jun	4,317	4.67	27.89	0.00	219.1	157,728	8.8
Jul	4,459	4.04	33.86	0.00	121.2	90,199	4.8
Aug	4,463	4.59	23.59	0.40	189.7	141,131	7.6
Sep	4,317	5.62	15.75	0.21	380.6	274,007	15.2
Oct	4,462	5.62	19.03	2.87	385.3	286,656	15.4
Nov	4,318	6.72	14.61	2.55	649.8	467,828	26.0
Dec	4,464	6.65	13.24	1.90	619.5	460,914	24.8
Overall	52,354	5.74	18.06	1.67	415.5	3,639,793	16.6

Cancel

Add Turbine Output Time Series To Data Set & Close









Results

- > SODAR and met tower study resulted in >98% correlation
- > Grant County sites have excellent wind resource potential
- ➤ Webster, Kanawha, Raleigh, Fayette sites are marginal for commercial development, better for smaller-scale turbines
- Could have future potential based on new technology developments (greater efficiency ratings, new blade designs, higher hub heights, etc.)
- Mingo and Wyoming sites have generally poor wind resource potential

Initiative 3

Renewable Energy (and Agriculture) Sub-Grants on Surface Mine Land Properties

Projects had to be located on former or current surface mine land in West Virginia

14 projects total since 2010

-Demonstration projects include solar, micro-hydro, tree/grass biomass-biofuel, agriculture, and combined solar/agriculture

Project Partners (project grantees, landowners, and direct project support):

West Virginia State University, McDowell County EDA, Arch Coal, Randolph County EDA, Appalachian Hardwood Center, Webster County EDA, Plum Creek Timber Company, WVU Research Corporation, McDowell County Schools, Regency Gas / PVR Partners, Monongalia County Schools, Morris Creek Watershed Association, WV Brownfields Assistance Center at Marshall University, Prichard Mining, WV National Guard, Williamson Health and Wellness Center, Mingo County Redevelopment Authority, Central Appalachian Empowerment Zone, Natural Resource Partners, Consolidated Coal, WVDEP-Division of Land Restoration, WV Department of Agriculture, U.S. Department of Agriculture, and multiple private contractors.














Solar arrays for classroom demonstration and education, with real-time system monitoring







System operated by WVDEP

Installing 2.88 kW solar panel array with battery power storage for automation of liming facility; off-grid power use / propane generator backup if needed


System installation Summer 2016















WV Turnpike Tunnel site, location of high tunnel with solar panels for aeroponic towers, under direction of WV State **University - Extension Service, using deep mine pool water.**

ARC / WVDOE funds being used for solar panels and battery bank for off-grid power use (low-flow pumps and lighting)

System Installation May-June 2016







Industry/Business, and Renewable Energy

THANKS